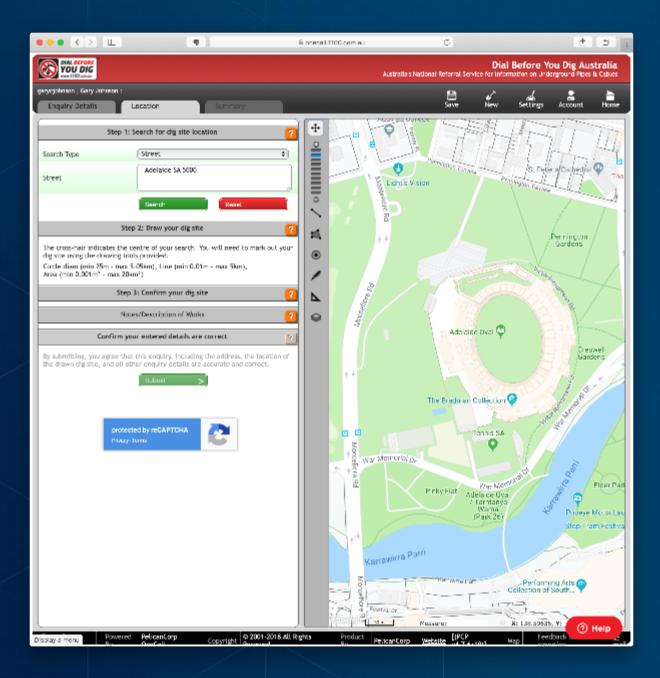
TOMORROW'S DBYD TODAY

Innovating approaches to asset protection







Job No 16303489

Phone: 1100 www.1100.com.au

Caller Details

Caller Id: 1794819 Phone: 0730273027 Mr Lendlease DBYD Mobile: Not Supplied Fax: Not Supplied Company: Lendlesse lendlease.2@lendlease.excave360.com Level 14, International Towers 3 300 Baranga Email: Address:

Barangaroo NSW 2000

Dig Site and Enquiry Details

WARNING. The map below only displays the location of the proposed dig site and does not display any asset owners' pipe or cables. The area highlighted has been used only to identify the participating asset owners, who will send information to you directly.



User Reference: **Dudley Park to Islington**

Working on Behalf of: Private **Enquiry Date:** Start Date: End Date: 17/05/2019 22/05/2019 30/06/2019 Address:

Islington Railway Station Dudley Park SA 5008 Job Purpose:

Onsite Activity: Excavation Mechanical Excavation Location in Road: Location of Workplace:

Road Reserve Carriage/Way, Footpath, Nature Strip

Check the location of the dig site is correct. If not submit a new enquiry. If the scope of works change, or pan validity dates expire, resubmit your enquiry.
 Do NOT dig without plans. Safe excavation is your responsibility. If you do not understand the plans or how to proceed safely, please contact the relevant asset owners.

Notes/Description of Works: Service locating and potholing

Your Responsibilities and Duty of Care

- . The lodgement of an engulry does not authorise the project to commence. You must obtain all necessary information from any and all likely
- impacted asset owners prior to excavation
- If plans are not necessed within 2 working days, contact the asset enters directly 8 quote their Sequence No.
 AUW/VS perform an origital impaction for the presence of assets. Should you require an origital location, contact the asset owners directly.
- Please remember, plans do not detail the exact location of assets.
- . Pothole to establish the exact location of all underground assets using a hand shovel, before using heavy machinery, Ensure you adhere to any State logislative requirements regarding Duty of Care and safe digging requirements.
- If you damage an underground asset you MUST advise the asset owner immediately.
 By using this service, you agree to Privacy Policy and the terms and disclaimers set out at www.1100.com.au
- + For more information on safe excavation practices, visit www.1100.com.au

Asset Owner Details

The assets owners listed below have been requested to contact you with information about their asset locations within 2 working days.

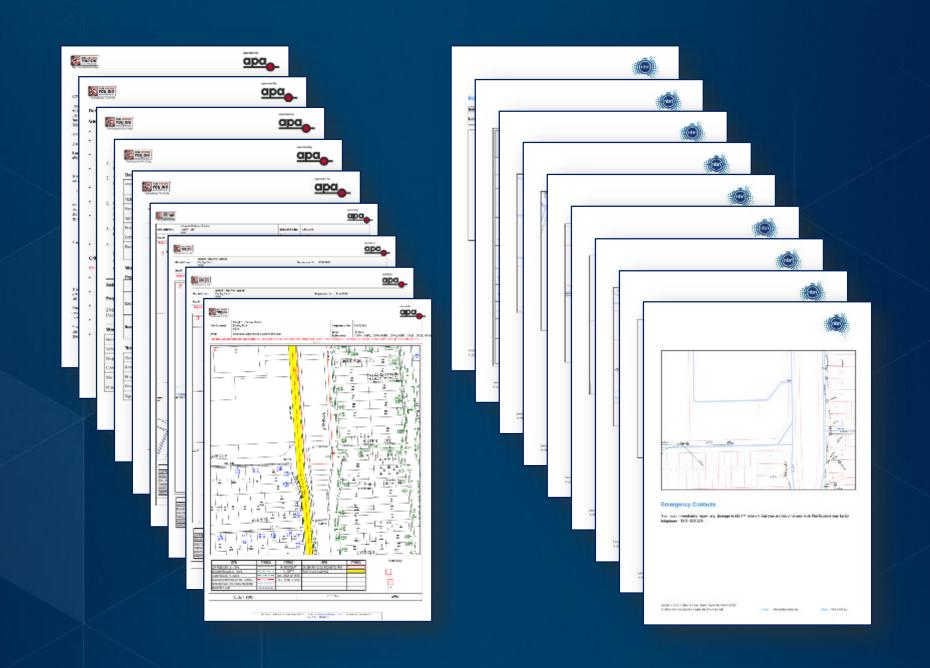
Additional time should be allowed for information issued by gost. It is your responsibility to identify the presence of any underground assets in and around your proposed dig site. Rease be aware, that not all asset owners are registered with the Dial Before You Dig service, so it is your responsibility to identify and contact any asset owners not listed here directly.

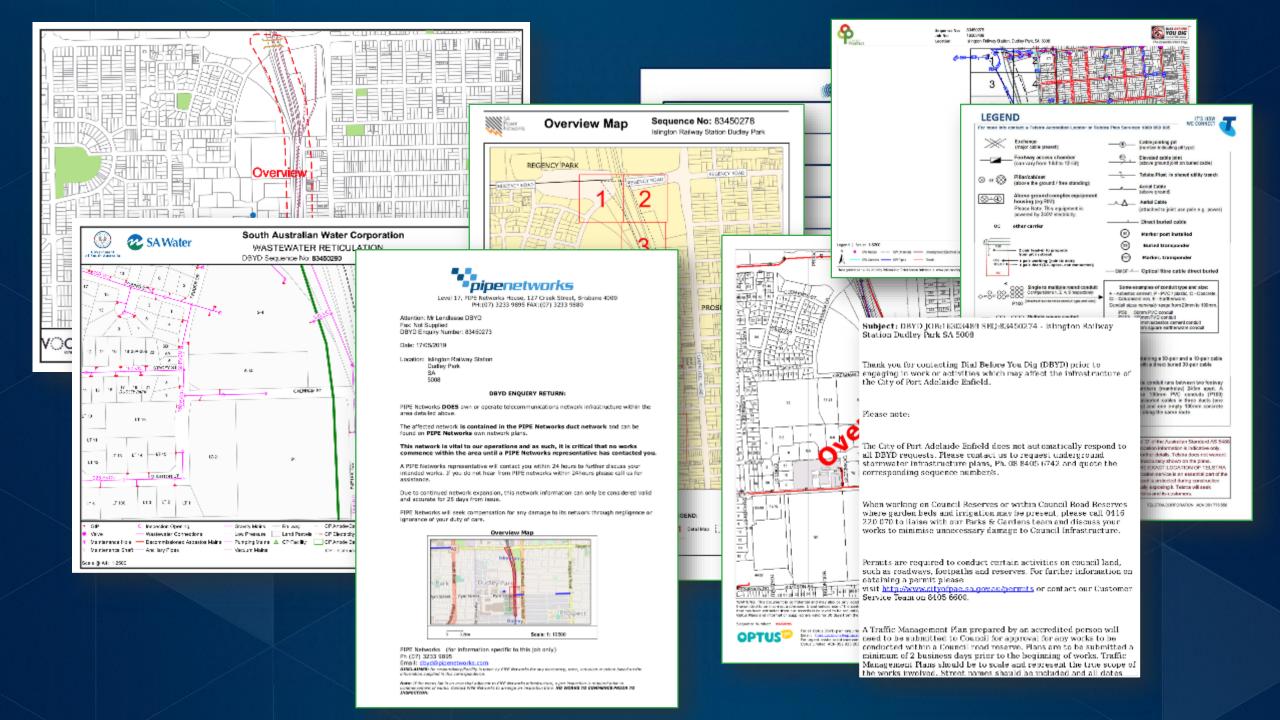
** Asset owners highlighted by asterials: ** require that you visit their offices to collect plans.

* Asset owners highlighted with a hash require that you call them to discuss your enougy or to obtain clans.

Seq. No.	Authority Name	Phone	Status
83450288	APA, Sa	0881154500	NOTIFIED
83450292	Australian Rail Track Corporation	0439745751	NOTIFIED
83450275	City of Prospect	0883428068	NOTIFIED
83450293	NBN Co, SaNt	1800626762	NOTIFIED
83450285	Optus and/or Uecomm, Sa	1800505777	NOTIFIED
83450273	PIPE Networks, Sa	1800201100	NOTIFIED
83450274	Port Adelaide Enfield (c) #	0884056742	NOTIFIED
83450278	SA Power Networks	0882920218	NOTIFIED
83450290	SA Water	0874241117	NOTIFIED
83450282	Telstra SANT	1800653935	NOTIFIED
83450272	Vocus Communications	0892446114	NOTIFIED
83450291	Vocus Communications	0892446114	NOTIFIED

Lodge Your Free Enquiry Online - 24 Hours a Day, Seven Days a Week





1 Enquiry 12 Utilities 37
Files

139 Pages

Challenges with today's situation

- Wide variety of response formats
- Difficulty orientating self against multi-page maps
- Little differentiation based on risk
- Too much information don't read it all
- Requires submission days in advance
- Admin overhead leads to favouring large enquiries
- Secondary workflows for accessing digital data

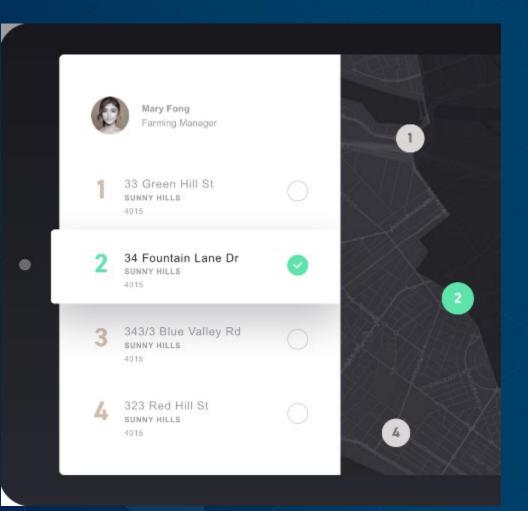
ESRI AUSTRALIA DESIGN PRINCIPLES





HUMAN CENTRED

Our solutions often serve a diverse range of users.



TASK ORIENTED

We begin the design process by identifying the user's purpose.



DELIGHTFUL EXPERIENCES

Our apps should deliver delightful and memorable experiences.



SMARTERWX Digital data options



PDF Map



Web Map

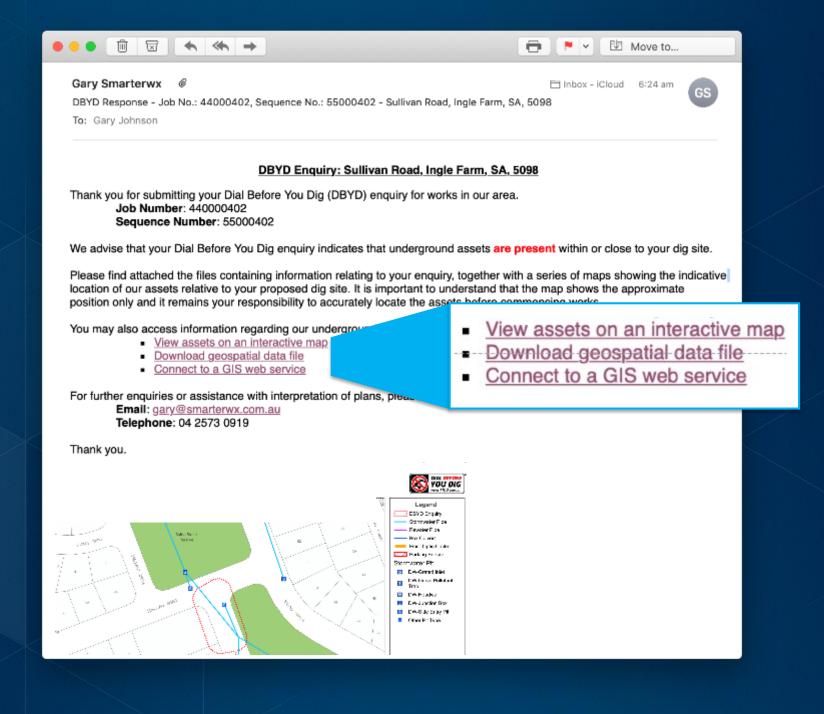


Data Download



GIS Web Service





Web Map





Data Download





GIS Web Service

- Proximity alerting
- Direct integration to asset data
- Show assets on project maps



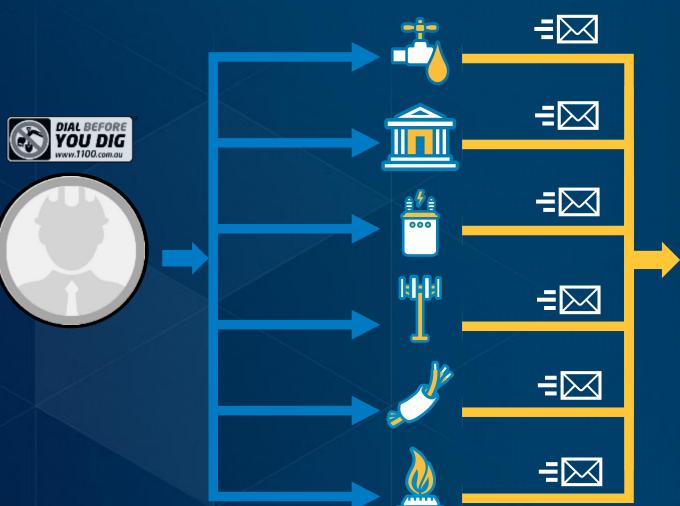
GIS Web Service

Augmented reality viewers

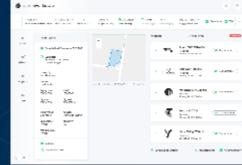




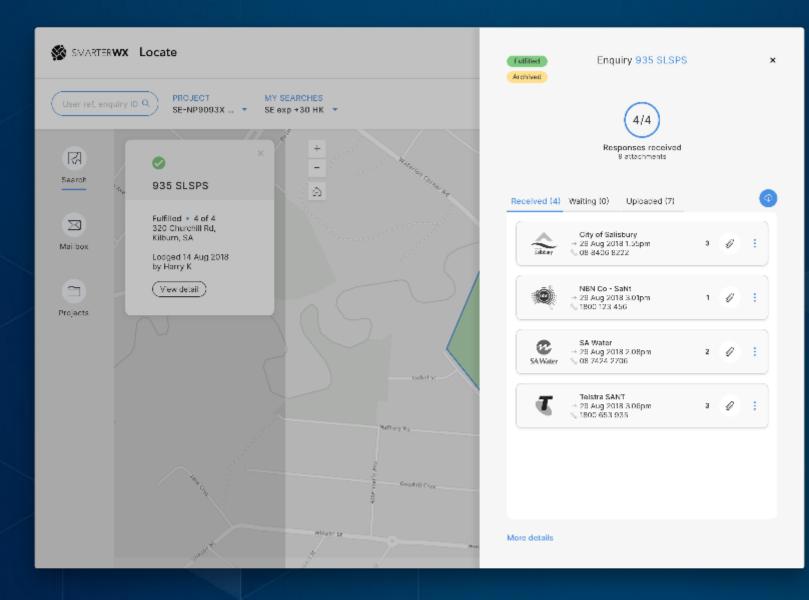
SMARTERWX Response collation

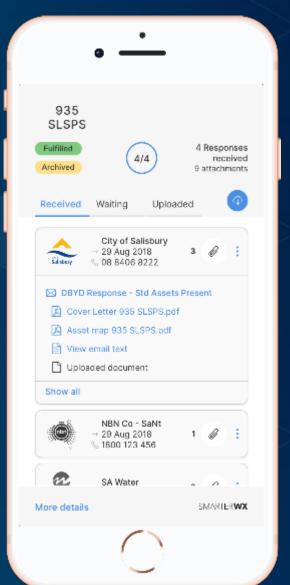






SmarterWX Locate receives emails on your behalf and collates them into an intuitive web map.





Improving Data Quality

- Located asset feedback loops
- Exposed asset photo libraries
- Sharing quality metadata







SMARTER WX

AUTOMATE

Adding contemporary data sharing techniques to the Dial Before You Dig enquiry process.



Reducing the risks when working with the Dial Before You Dig process.

TOMORROW'S DBYD TODAY

esriaustralia.com.au/smarterwx

gjohnson@esriaustralia.com.au

